Statutory Public Meeting

192748 Southgate Sideroad 19, Township of Southgate

File: C9-23 & OPA1-23

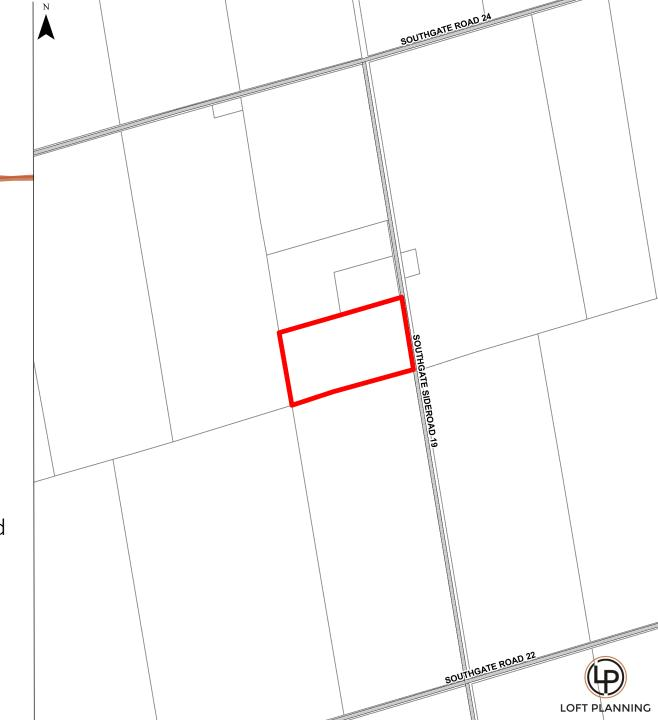
Applicant: NB Martin Mfg. Inc.

January 24, 2024 – Public Meeting

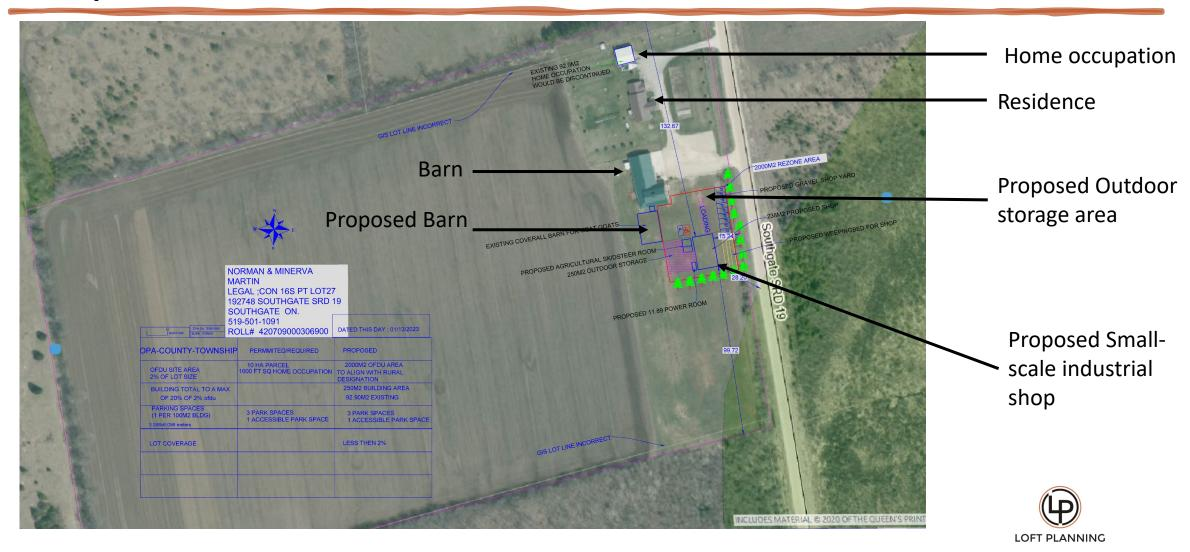


Site Location

- 192748 Southgate Sideroad 19, in the Township of Southgate.
- Located on the west side of Southgate Sideroad 19.
 - ➤ Lot Area 10 ha.
 - ➤ Lot Frontage 238 m on Southgate Sideroad 19.
- Agricultural parcel of land with a single detached residence, accessory structure (home occupation) and barn.
- Existing home occupation which would be discontinued upon approval of this application.
- Located in a rural area.
- Lands contain 8 ha of tillable fields.
- The lands are partially regulated by the SVCA.



Proposed Site Plan



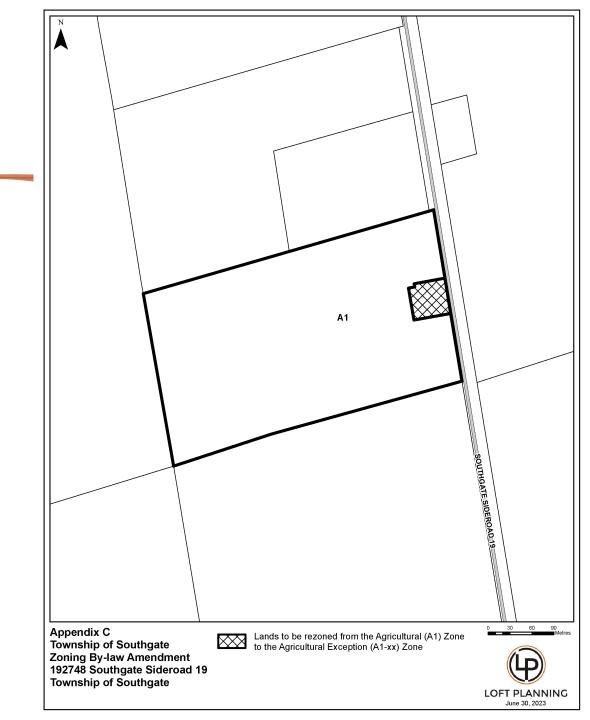
Local OPA

- Lands are designated Agricultural and Hazard in the Township of Southgate Official Plan.
 - The **Purpose** of the proposed OPA is to re-designate a portion of the lands to permit an on-farm diversified use (OFDU) with a combined area of 2,000 sqm on an undersized property (10 ha) designated Agricultural.
 - ➤ The **Effect** of the OPA will be to re-designate a portion of the lands to the Agricultural Site Specific designation to permit an on-farm diversified use (OFDU) with a combined area of 2,000 sqm on an undersized property (10 ha).



Proposed ZBA

- Lands are zoned Agricultural (A1) in the Township of Southgate Zoning By-law 19-2002.
 - ➤ The **Purpose** of the proposed ZBA will rezone the subject lands from 'Agricultural' (A1) to 'Agricultural with Exception (A1-XXXX).
 - The **Effect** of ZBA will permit a 'small-scale industrial use' on site.
 - Exception (-XXXX) is required for the minimum front yard setback for small-scale commercial/industrial buildings from 20 m to 15.28 m.



Agricultural Impact

- The 8 ha of tillable lands have remained relatively unchanged since 2010.
- The area proposed for the on-farm diversified use is not currently within agricultural production.
- Natural heritage features are present on adjacent lands, including Significant Woodlands to the west and Other Wetlands to the east.
- Smaller farm parcels are located to the north that do not appear to have large tillable acreages.
- MDS has been calculated and is met, it is not anticipated that the shop will impact surrounding agricultural operations.



Site Photos



Subject Lands from Southgate Road



Existing Home Occupation



Conclusion

- County of Grey
 - Approved OPA 18 on November 23, 2023.
- The Applications are in keeping with the Planning Act RSO 1990, and are consistent with the Provincial Policy Statement, 2020.
- The Applications conform to the County of Grey
 Official Plan and the Township of Southgate Official
 Plan, <u>as amended</u>.
- The Application, generally complies with the Township of Southgate Zoning By-law 19-2002, <u>as</u> amended.

