THE POSITION OF POLE LINES, CONDUITS, WATERMAINS, SEWERS AND OTHER UNDERGROUND AND OVERGROUND UTILITIES AND STRUCTURES IS NOT

ECO PARKWAY INDUSTRIAL DEVELOPMENT

TOWNSHIP OF SOUTHGATE COUNTY OF GREY

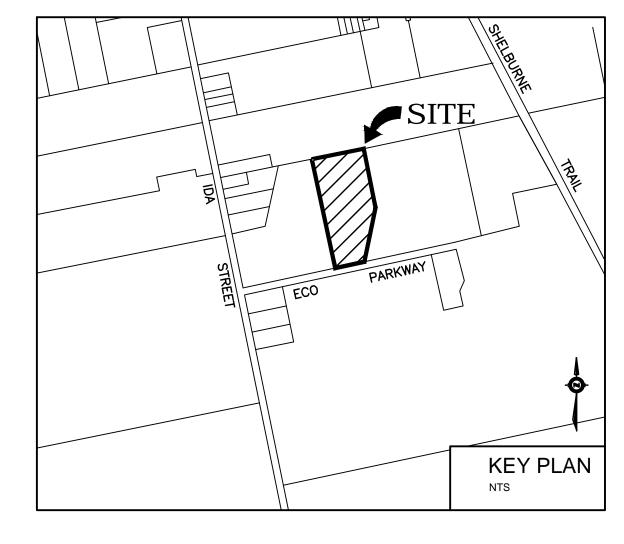
CONTRACT NO. 21-03710-01

MAYOR: MR. JOHN WOODBURY

CHIEF ADMINISTRATIVE OFFICER : MR .DAVE MILLINER CHIEF BUILDING OFFICIAL : MR. BEV FISHER


OWNER:

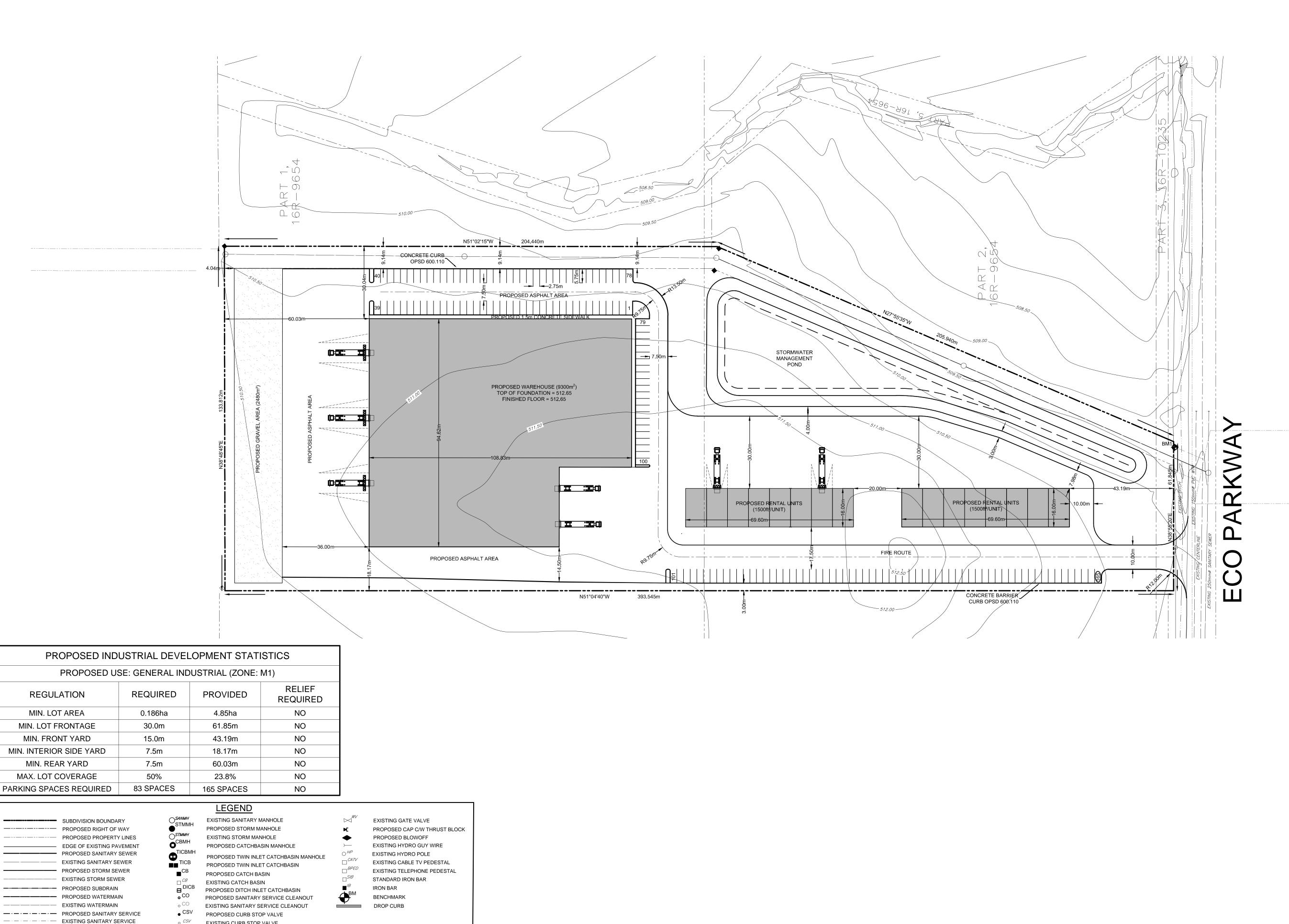
WILSON DEVELOPMENTS



Index

SHEET No.	DESCRIPTION
03710-SP1	DEVELOPMENT SITE PLAN
03710-SS1	SITE SERVICING PLAN
03710-SGR1	SITE GRADING PLAN
03710-DET1	MISCELLANEOUS DETAILS I




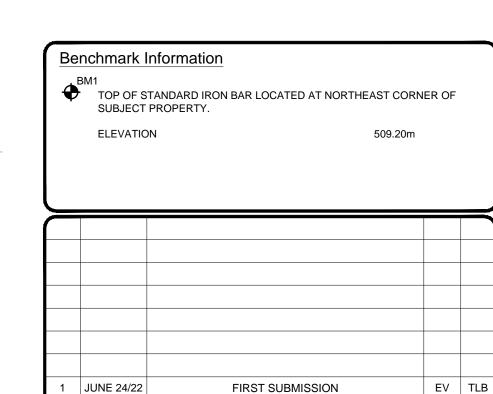


THE POSITION OF POLE LINES, CONDUITS, WATERMAINS, SEWERS AND OTHER UNDERGROUND AND OVERGROUND UTILITIES AND STRUCTURES IS NOT NECESSARILY SHOWN ON THE DRAWINGS, AND, WHERE SHOWN, THE ACCURACY OF THE POSITION OF SUCH UTILITIES AND STRUCTURES IS NOT GUARANTEED. BEFORE STARTING WORK, THE CONTRACTOR SHALL INFORM HIMSELF OF THE EXACT LOCATION OF ALL SUCH UTILITIES AND STRUCTURES, AND SHALL ASSUME ALL LIABILITY FOR DAMAGE TO THEM.

- PROPERTY BOUNDARY DERIVED FROM INFORMATION SHOWN ON PLAN 16R-11609 BY VAN HARTEN SURVEYING INC. TOPOGRAPHICAL INFORMATION DERIVED FROM FIELD SURVEY BY
- WILSON-FORD AS SUPPLIED BY THE TOWNSHIP OF SOUTHGATE. SEE SHEET 03710-DET1 FOR TYPICAL CROSS-SECTION AND PAVEMENT
- . ALL ORGANIC MATERIAL WITHIN 1.2m OF FINISHED PROFILE GRADE TO BE REMOVED FROM ALL AREAS UNDER THE TRAVELLED PORTION OF THE ROAD.
- COVER OVER WATERMAIN TO BE MINIMUM 2.0m AT ALL POINTS. . ALL WATERMAINS SHALL BE CONSTRUCTED OF PVC DR18.
- SANITARY SEWER SHALL BE CONSTRUCTED OF PVC SDR35. . ALL JOINTS OF SANITARY MAINTENANCE HOLES TO BE CAULKED WITH MIN.
- 15mm BEAD, INSTALLED ON THE TOP OF JOINT OF EACH SECTION PRIOR TO SECTION ABOVE BEING INSTALLED. CAULKING TO BE SIKAFLEX 1A OR APPROVED EQUIVALENT.
- MAINTAIN 2.50m HORIZONTAL AND 0.50m VERTICAL SEPERATION BETWEEN STORM/SANITARY SEWERS AND WATERMAIN.
- . ALL STORM CATCHBASINS TO HAVE A MINIMUM SUMP OF 600mm AND ALL STORM MAINTENANCE HOLES TO HAVE A MINIMUM SUMP OF 300mm.
- 1. FIELD LOCATES OF ALL UNDERGROUND UTILITIES INCLUDING BUT NOT LIMITED TO; UNDERGROUND GAS, HYDRO, TELEPHONE, AND CABLE
- TELEVISION SHALL BE ARRANGED PRIOR TO CONSTRUCTION AND IS THEREFORE RESPONSIBILITY OF THE CONTRACTOR.
- 12. THIS DRAWING IS NOT TO BE USED FOR CONSTRUCTION PURPOSES UNTIL STAMPED 'ISSUED FOR CONSTRUCTION'.
- 3. ALL CONSTRUCTION SHALL BE COMPLETED IN ACCORDANCE WITH THE


TOWNSHIP OF SOUTHGATE'S MUNICIPAL SERVICING STANDARDS.





REVISION / ISSUE Seal not valid unless signed and dated

DATE



DESCRIPTION

BY APPD



517 - 10th STREET, Hanover, Ontario N4N 1R4 Telephone: (519) 506-5959 www.cobideeng.com

PROPOSED INDUSTRIAL SITE PART OF LOT 235 AND 236 FORMER TOWNSHIP OF PROTON TOWNSHIP OF SOUTHGATE DEVELOPMENT SITE PLAN

Client:	WILSON DEVELOPMENTS					
Design:	TLB	Scale:	1:750			
Drawn:	KW	Approved:				
Checked:	TLB					
Date:	JAN 2022			Design Engineer		
DRAWIN	G No.		03710-SP	1		

----- PROPOSED WATER SERVICE

PROPOSED STORM SERVICE

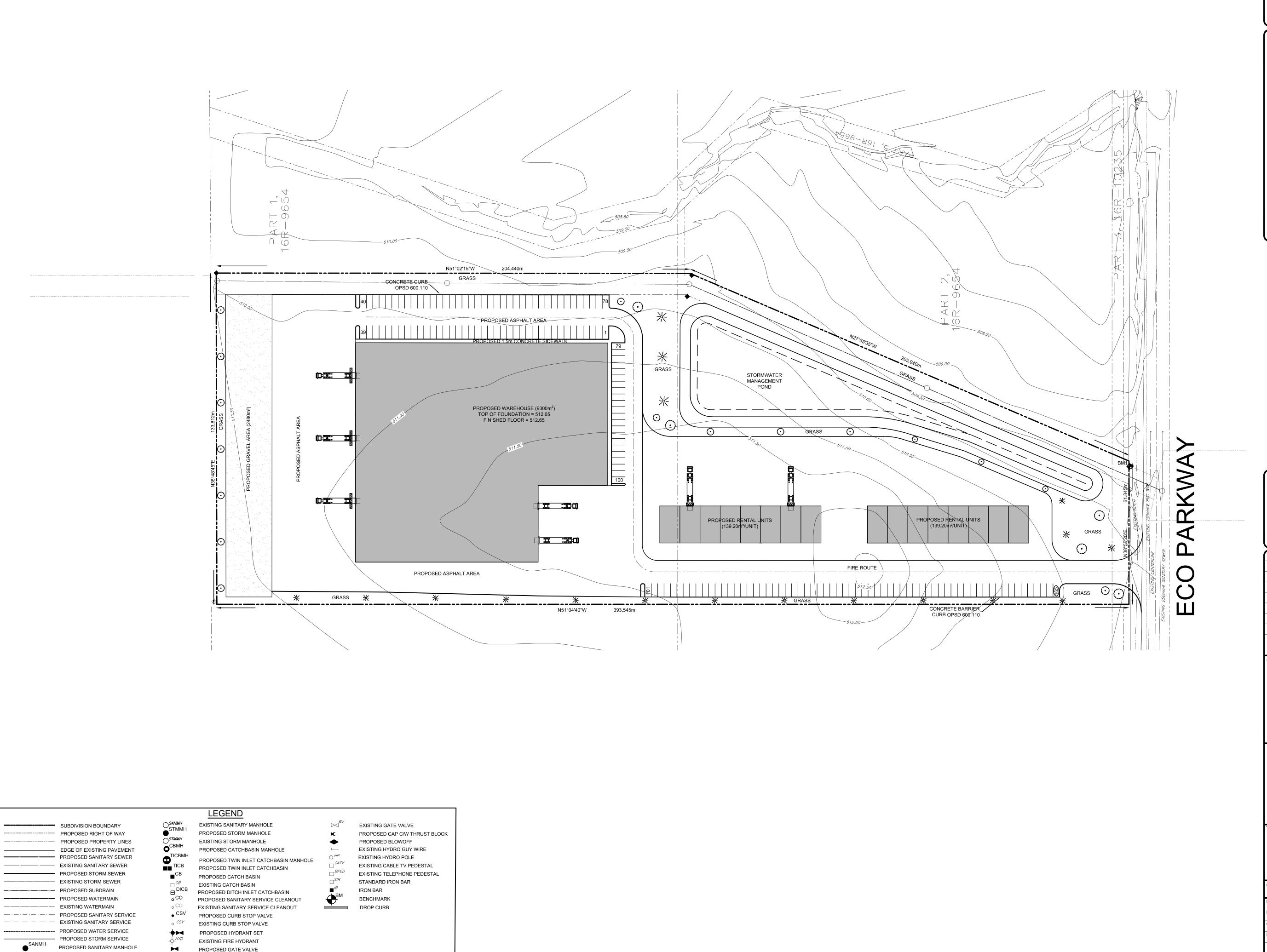
PROPOSED SANITARY MANHOLE

EXISTING CURB STOP VALVE

PROPOSED HYDRANT SET


EXISTING FIRE HYDRANT

PROPOSED GATE VALVE



THE POSITION OF POLE LINES, CONDUITS, WATERMAINS, SEWERS AND OTHER UNDERGROUND AND OVERGROUND UTILITIES AND STRUCTURES IS NOT NECESSARILY SHOWN ON THE DRAWINGS, AND, WHERE SHOWN, THE ACCURACY OF THE POSITION OF SUCH UTILITIES AND STRUCTURES IS NOT GUARANTEED. BEFORE STARTING WORK, THE CONTRACTOR SHALL INFORM HIMSELF OF THE EXACT LOCATION OF ALL SUCH UTILITIES AND STRUCTURES, AND SHALL ASSUME ALL LIABILITY FOR DAMAGE TO THEM.

- PROPERTY BOUNDARY DERIVED FROM INFORMATION SHOWN ON PLAN 16R-11609 BY VAN HARTEN SURVEYING INC.
- TOPOGRAPHICAL INFORMATION DERIVED FROM FIELD SURVEY BY WILSON-FORD AS SUPPLIED BY THE TOWNSHIP OF SOUTHGATE. SEE SHEET 03710-DET1 FOR TYPICAL CROSS-SECTION AND PAVEMENT
- . ALL ORGANIC MATERIAL WITHIN 1.2m OF FINISHED PROFILE GRADE TO BE REMOVED FROM ALL AREAS UNDER THE TRAVELLED PORTION OF THE ROAD.
- COVER OVER WATERMAIN TO BE MINIMUM 2.0m AT ALL POINTS. . ALL WATERMAINS SHALL BE CONSTRUCTED OF PVC DR18.
- SANITARY SEWER SHALL BE CONSTRUCTED OF PVC SDR35.
- . ALL JOINTS OF SANITARY MAINTENANCE HOLES TO BE CAULKED WITH MIN. 15mm BEAD, INSTALLED ON THE TOP OF JOINT OF EACH SECTION PRIOR TO SECTION ABOVE BEING INSTALLED. CAULKING TO BE SIKAFLEX 1A OR
- APPROVED EQUIVALENT. MAINTAIN 2.50m HORIZONTAL AND 0.50m VERTICAL SEPERATION BETWEEN
- STORM/SANITARY SEWERS AND WATERMAIN.). ALL STORM CATCHBASINS TO HAVE A MINIMUM SUMP OF 600mm AND ALL
- STORM MAINTENANCE HOLES TO HAVE A MINIMUM SUMP OF 300mm.
- 1. FIELD LOCATES OF ALL UNDERGROUND UTILITIES INCLUDING BUT NOT LIMITED TO; UNDERGROUND GAS, HYDRO, TELEPHONE, AND CABLE
- TELEVISION SHALL BE ARRANGED PRIOR TO CONSTRUCTION AND IS THEREFORE RESPONSIBILITY OF THE CONTRACTOR.
- 12. THIS DRAWING IS NOT TO BE USED FOR CONSTRUCTION PURPOSES UNTIL STAMPED 'ISSUED FOR CONSTRUCTION'.
- 3. ALL CONSTRUCTION SHALL BE COMPLETED IN ACCORDANCE WITH THE
- TOWNSHIP OF SOUTHGATE'S MUNICIPAL SERVICING STANDARDS.



Benchmark Information

ELEVATION

TOP OF STANDARD IRON BAR LOCATED AT NORTHEAST CORNER OF SUBJECT PROPERTY.

509.20m

1	JULY 25/22	FIRST SUBMISSION	EV	TLB
No.	DATE	DESCRIPTION	BY	APPD

REVISION / ISSUE

Seal not valid unless signed and dated



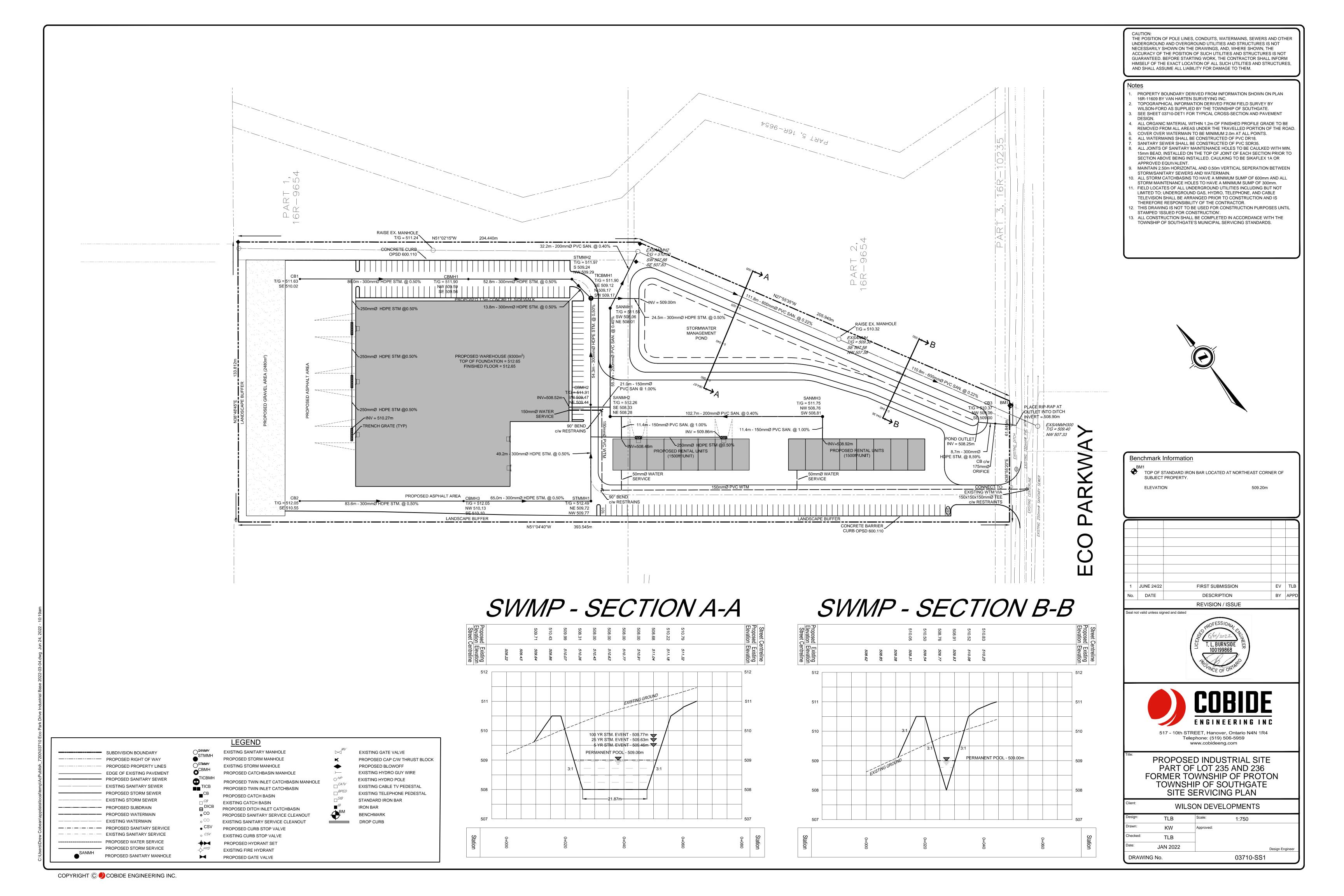
Telephone: (519) 506-5959 www.cobideeng.com

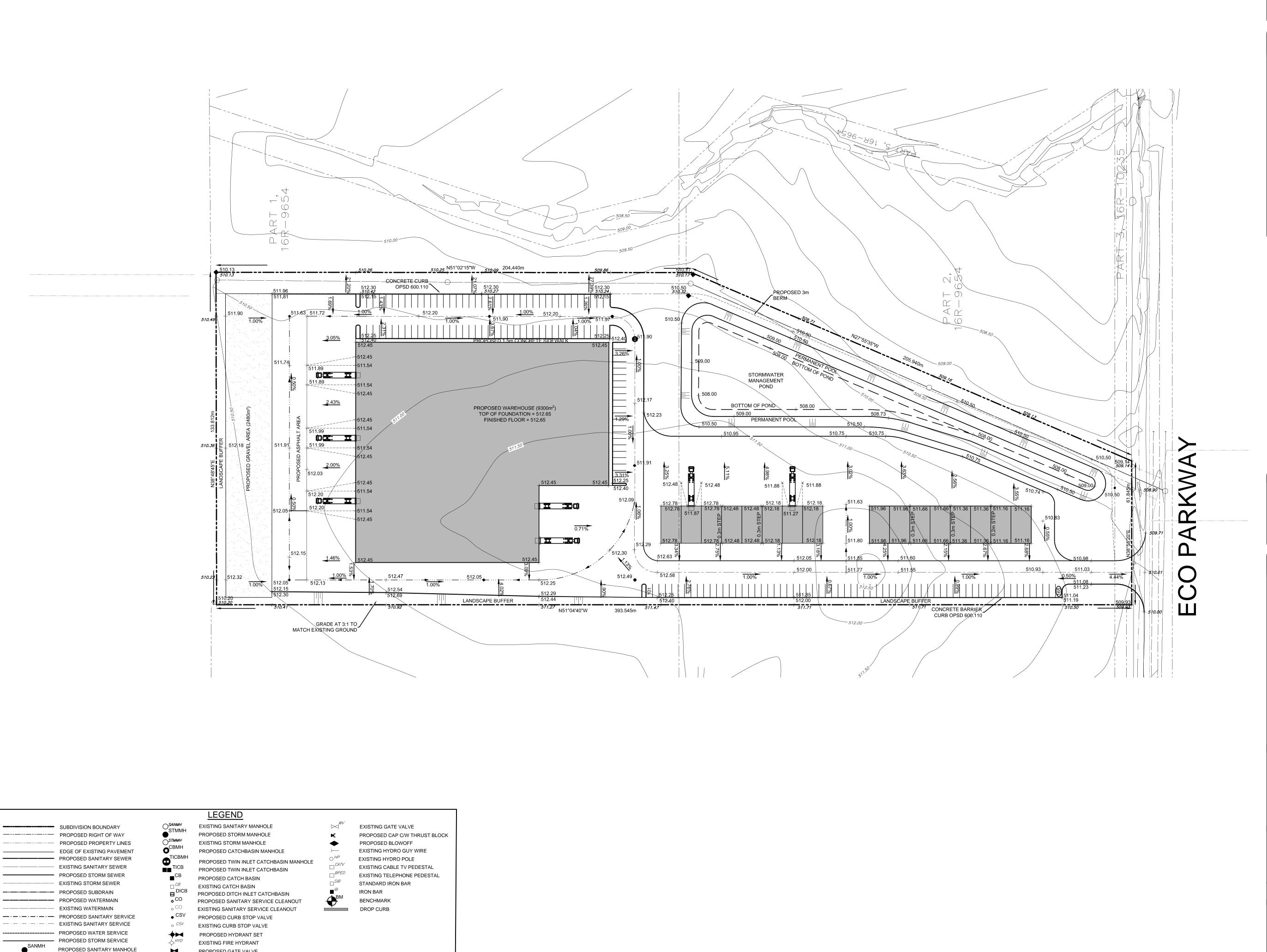
PROPOSED INDUSTRIAL SITE PART OF LOT 235 AND 236 FORMER TOWNSHIP OF PROTON TOWNSHIP OF SOUTHGATE LANDSCAPE PLAN

WILSON DEVELOPMENTS 1:750

KW TLB JAN 2022

Design Engineer 03710-LP1 DRAWING No.





THE POSITION OF POLE LINES, CONDUITS, WATERMAINS, SEWERS AND OTHER UNDERGROUND AND OVERGROUND UTILITIES AND STRUCTURES IS NOT NECESSARILY SHOWN ON THE DRAWINGS, AND, WHERE SHOWN, THE ACCURACY OF THE POSITION OF SUCH UTILITIES AND STRUCTURES IS NOT GUARANTEED. BEFORE STARTING WORK, THE CONTRACTOR SHALL INFORM HIMSELF OF THE EXACT LOCATION OF ALL SUCH UTILITIES AND STRUCTURES, AND SHALL ASSUME ALL LIABILITY FOR DAMAGE TO THEM.

- PROPERTY BOUNDARY DERIVED FROM INFORMATION SHOWN ON PLAN 16R-11609 BY VAN HARTEN SURVEYING INC. TOPOGRAPHICAL INFORMATION DERIVED FROM FIELD SURVEY BY
- WILSON-FORD AS SUPPLIED BY THE TOWNSHIP OF SOUTHGATE. SEE SHEET 03710-DET1 FOR TYPICAL CROSS-SECTION AND PAVEMENT
- . ALL ORGANIC MATERIAL WITHIN 1.2m OF FINISHED PROFILE GRADE TO BE REMOVED FROM ALL AREAS UNDER THE TRAVELLED PORTION OF THE ROAD.
- COVER OVER WATERMAIN TO BE MINIMUM 2.0m AT ALL POINTS. ALL WATERMAINS SHALL BE CONSTRUCTED OF PVC DR18.
- SANITARY SEWER SHALL BE CONSTRUCTED OF PVC SDR35. ALL JOINTS OF SANITARY MAINTENANCE HOLES TO BE CAULKED WITH MIN.
- 15mm BEAD, INSTALLED ON THE TOP OF JOINT OF EACH SECTION PRIOR TO SECTION ABOVE BEING INSTALLED. CAULKING TO BE SIKAFLEX 1A OR
- APPROVED EQUIVALENT. MAINTAIN 2.50m HORIZONTAL AND 0.50m VERTICAL SEPERATION BETWEEN
- STORM/SANITARY SEWERS AND WATERMAIN. . ALL STORM CATCHBASINS TO HAVE A MINIMUM SUMP OF 600mm AND ALL
- STORM MAINTENANCE HOLES TO HAVE A MINIMUM SUMP OF 300mm. 1. FIELD LOCATES OF ALL UNDERGROUND UTILITIES INCLUDING BUT NOT
- LIMITED TO; UNDERGROUND GAS, HYDRO, TELEPHONE, AND CABLE
- TELEVISION SHALL BE ARRANGED PRIOR TO CONSTRUCTION AND IS THEREFORE RESPONSIBILITY OF THE CONTRACTOR.
- 12. THIS DRAWING IS NOT TO BE USED FOR CONSTRUCTION PURPOSES UNTIL STAMPED 'ISSUED FOR CONSTRUCTION'.
- 3. ALL CONSTRUCTION SHALL BE COMPLETED IN ACCORDANCE WITH THE

TOWNSHIP OF SOUTHGATE'S MUNICIPAL SERVICING STANDARDS.

Benchmark Information TOP OF STANDARD IRON BAR LOCATED AT NORTHEAST CORNER OF **ELEVATION** 509.20m

FIRST SUBMISSION EV TLE JUNE 24/22 DATE DESCRIPTION BY APPD REVISION / ISSUE

Seal not valid unless signed and dated



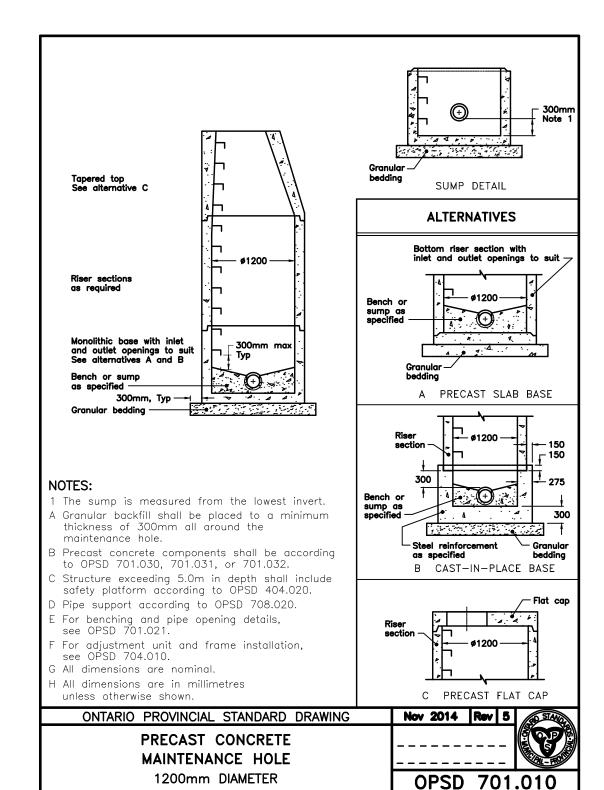


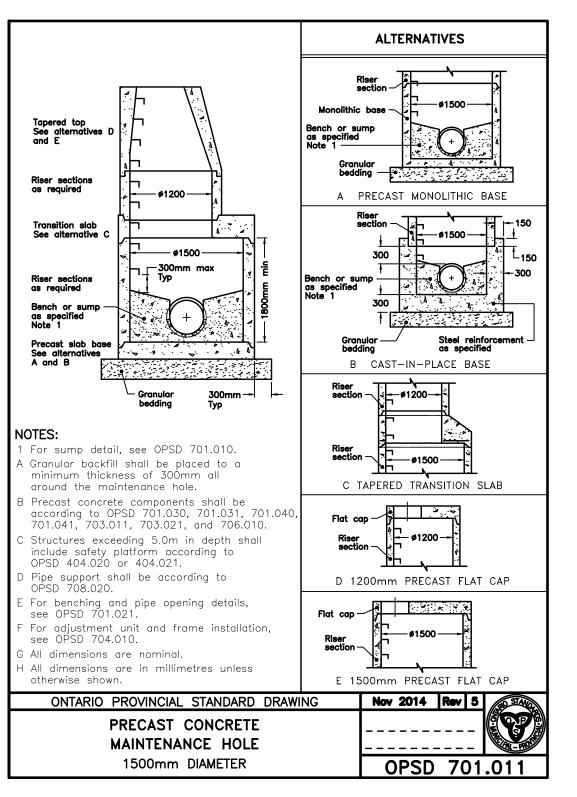
Telephone: (519) 506-5959 www.cobideeng.com

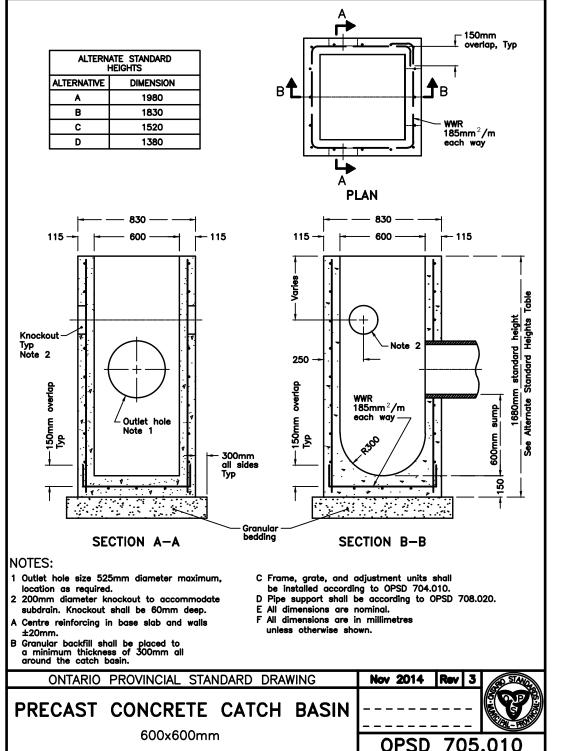
PROPOSED INDUSTRIAL SITE PART OF LOT 235 AND 236 FORMER TOWNSHIP OF PROTON TOWNSHIP OF SOUTHGATE SITE GRADING PLAN

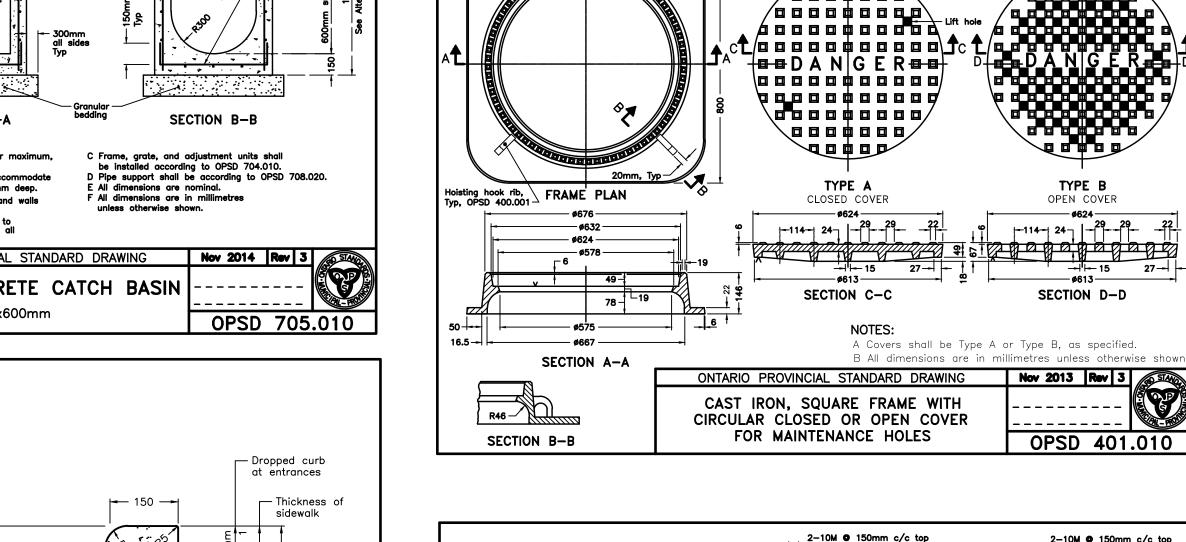
WILSON DEVELOPMENTS 1:750 KW TLB JAN 2022 Design Engineer 03710-SG1 DRAWING No.

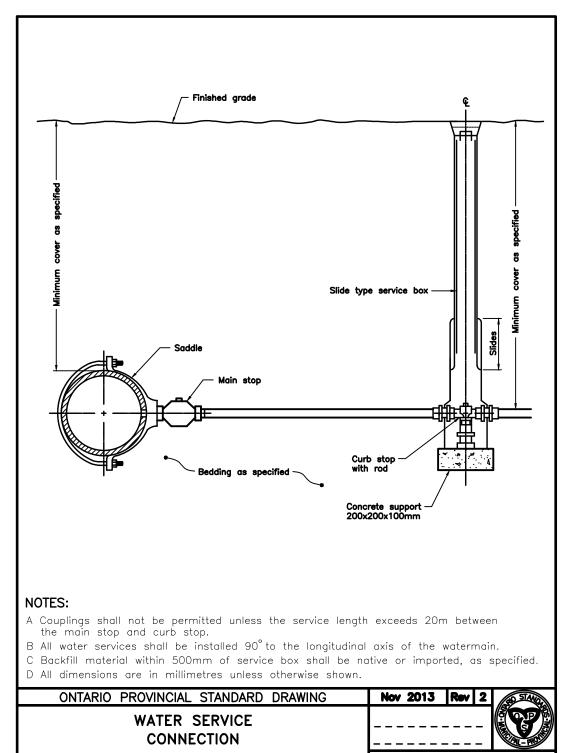
PROPOSED GATE VALVE

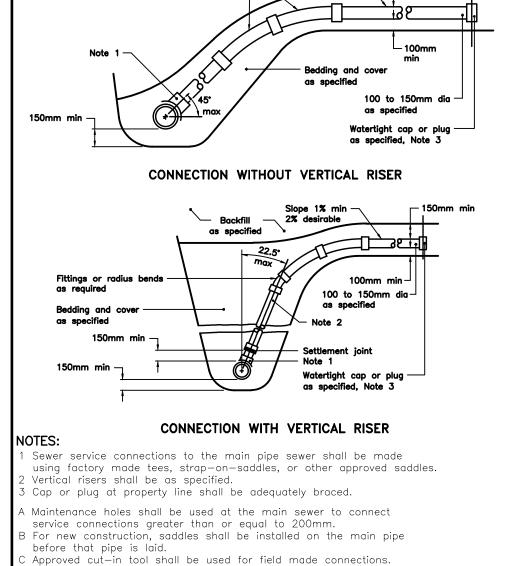










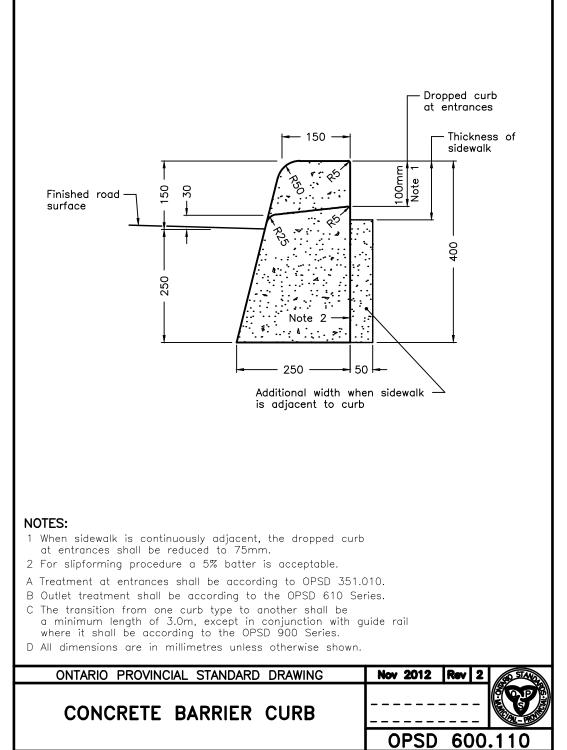


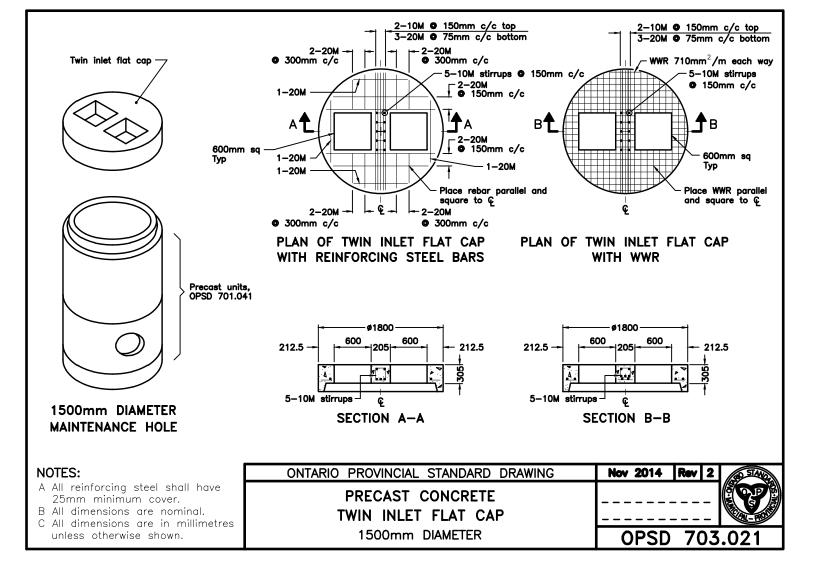
All dimensions are in millimetres unless otherwise shown.

ONTARIO PROVINCIAL STANDARD DRAWING

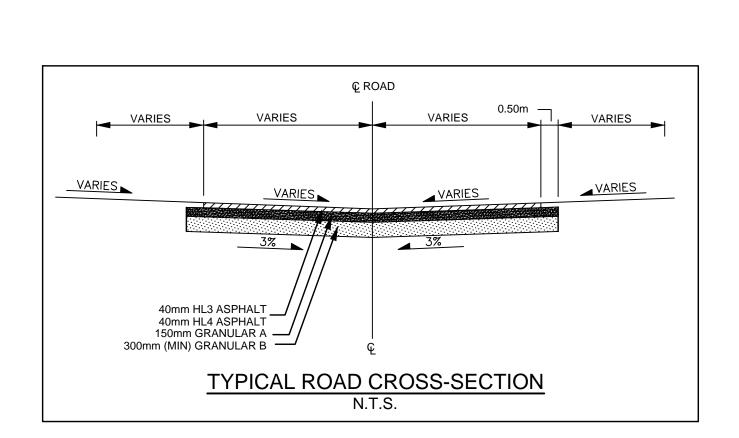
SEWER SERVICE CONNECTIONS

— 150mm min

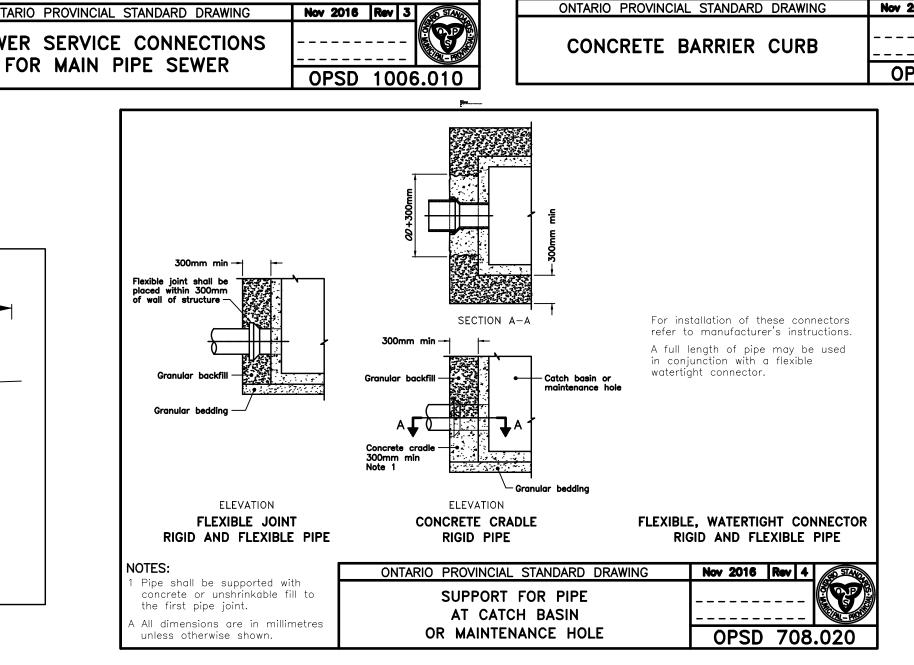


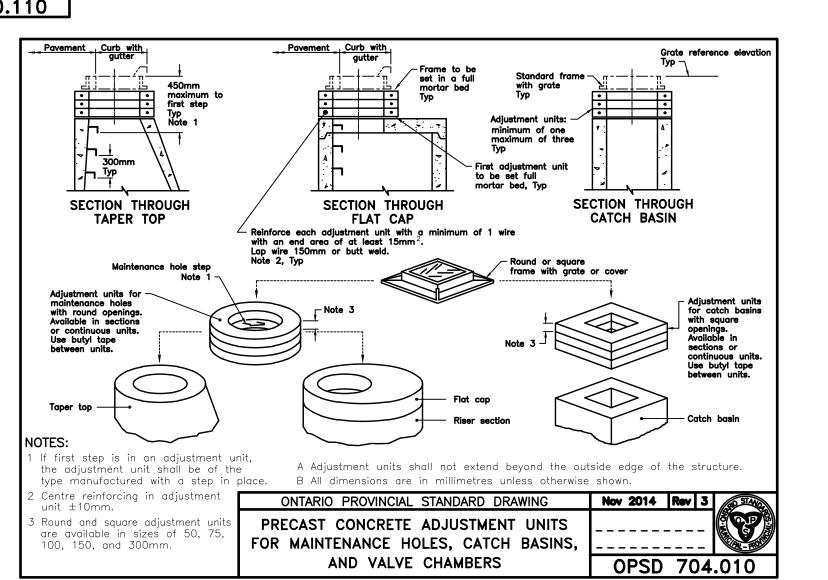



/8884888



OPSD 1104.020







THE POSITION OF POLE LINES, CONDUITS, WATERMAINS, SEWERS AND OTHER UNDERGROUND AND OVERGROUND UTILITIES AND STRUCTURES IS NOT

NECESSARILY SHOWN ON THE DRAWINGS, AND, WHERE SHOWN, THE ACCURACY OF THE POSITION OF SUCH UTILITIES AND STRUCTURES IS NOT GUARANTEED, BEFORE STARTING WORK, THE CONTRACTOR SHALL INFORM HIMSELF OF THE EXACT LOCATION OF ALL SUCH UTILITIES AND STRUCTURES,

AND SHALL ASSUME ALL LIABILITY FOR DAMAGE TO THEM.

32, 38, and 50mm DIAMETER SIZES